West Seattle and Ballard Link Extensions

CID/SODO Community Advisory Group 2/9/2022





Agenda

- Welcome and introductions
- Community Engagement and Collaboration
- Draft EIS Results Overview: CID/SODO
- City of Seattle: Engaging in the Draft EIS process
- Next steps, next meeting and online open house

Why we're here today

- Learn about community engagement and collaboration
- Learn about the Draft EIS results for this segment
- Hear from CAG members questions, initial reflections and what you would like to understand better as you compare alternatives



Agenda

- Welcome and introductions
- Community Engagement and Collaboration
- Draft EIS Results Overview: CID/SODO
- City of Seattle: Engaging in the Draft EIS process
- Next steps, next meeting and online open house

Meeting etiquette and accessibility



Upon joining the meeting, please mute your line when you are not speaking to minimize audio feedback. Unmute before talking.



Please raise your "hand" if you have a question or comment. Facilitator will call on you to speak.

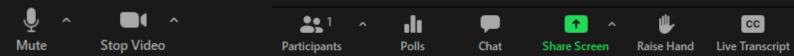


One person speaks at a time. Please reference a slide number if referencing something on the screen and/or indicate who question or comment is directed to as appropriate.



More





Mute/Unmute

*****1

Participants

ılı

Polls

Chat

^

Share Screen

⋓

Raise Hand

cc

Live Transcript

More



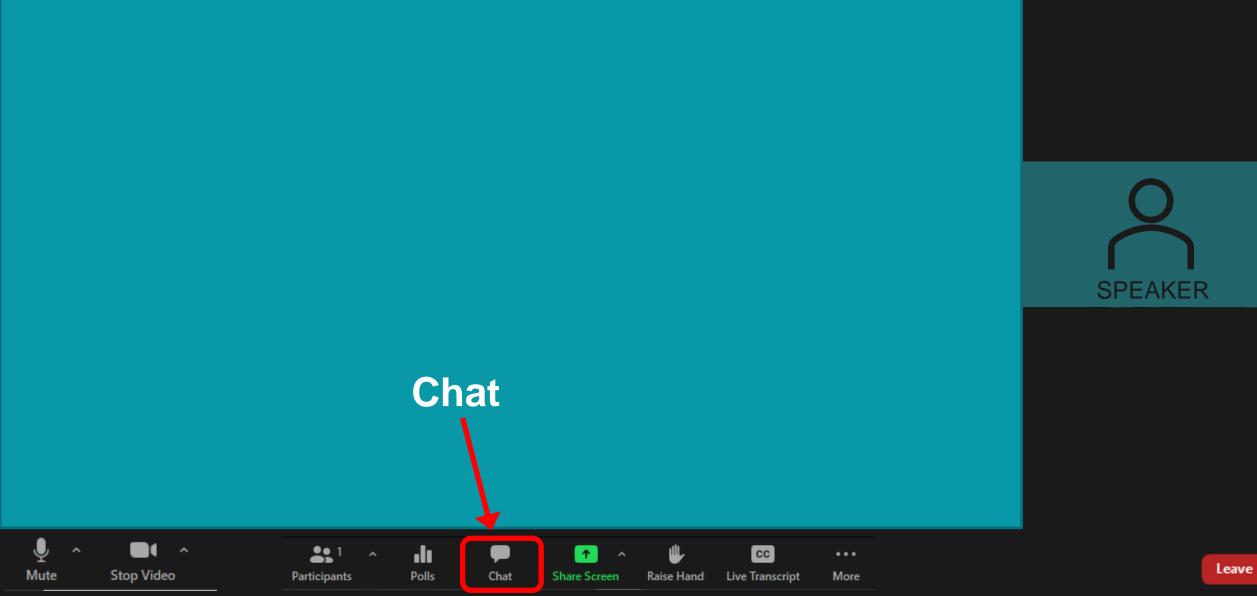
Leave

SPEAKER

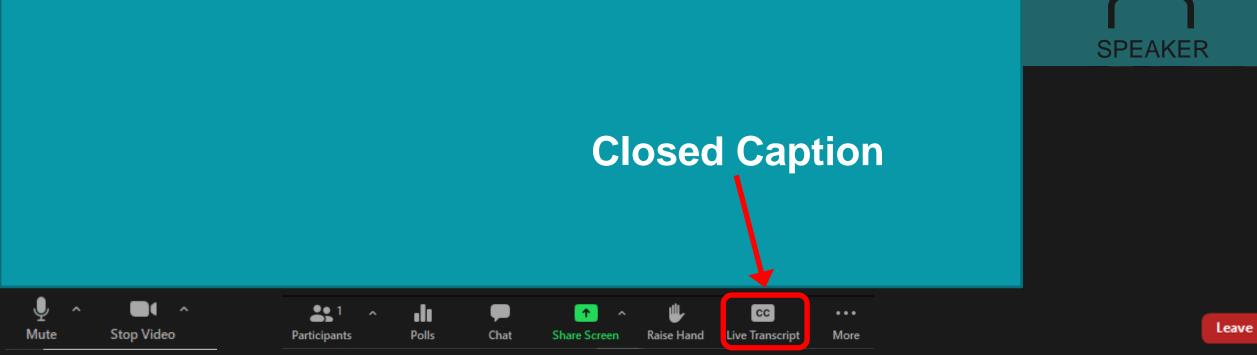












Introductions

Please share briefly:

- 1) Your name,
- 2) Pronouns

3) Briefly share, what do you do when you are not at a CAG meeting?



Agenda

- Welcome and introductions
- Community Engagement and Collaboration
- Draft EIS Results Overview: CID/SODO
- City of Seattle: Engaging in the Draft EIS process
- Next steps, next meeting and online open house

Operating plan: 2032

Hilltop



Operating plan: 2042

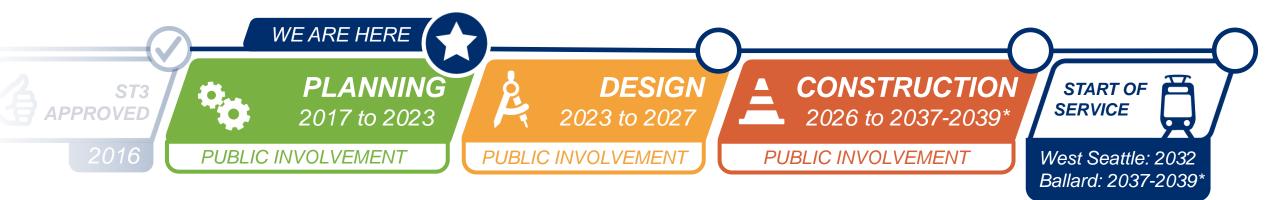




Ν

 \bigcirc

West Seattle and Ballard Link Extensions Project timeline



14 *Smith Cove to Ballard: Target delivery 2037 / affordable delivery 2039 Learn more at soundtransit.org/realignment



ST3 APPROVED 2016



PLANNING

2017–2019

Alternatives development

Feb–March 2018: Early scoping



- Feb–April 2019: Scoping
- May–Oct 2019: Board identified preferred alternatives and other DEIS alternatives

2019–2023

Environmental review

- Early 2022: Publish Draft EIS
- Public comment period
- Board confirms or modifies preferred alternatives
- 2023: Publish Final EIS
- Board selects projects to be built
- Federal Record of Decision

PUBLIC INVOLVEMENT



Alternatives development screening process

Broad range of initial alternatives

Refine remaining alternatives

Further evaluation

Preferred alternative(s) and other EIS alternatives





Draft EIS alternatives

What we're studying in this phase

Preferred Alternatives

Preferred Alternatives with Third-Party Funding

Other Draft EIS alternatives

*Dates reflect an affordable schedule based on current financial projections and cost estimates, and a target schedule.



Draft EIS Comment Period



Published Draft EIS Jan. 28, 2022



Review and comment by April 28, 2022!

West Seattle and Ballard Link Extensions Draft Environmental Impact Statement

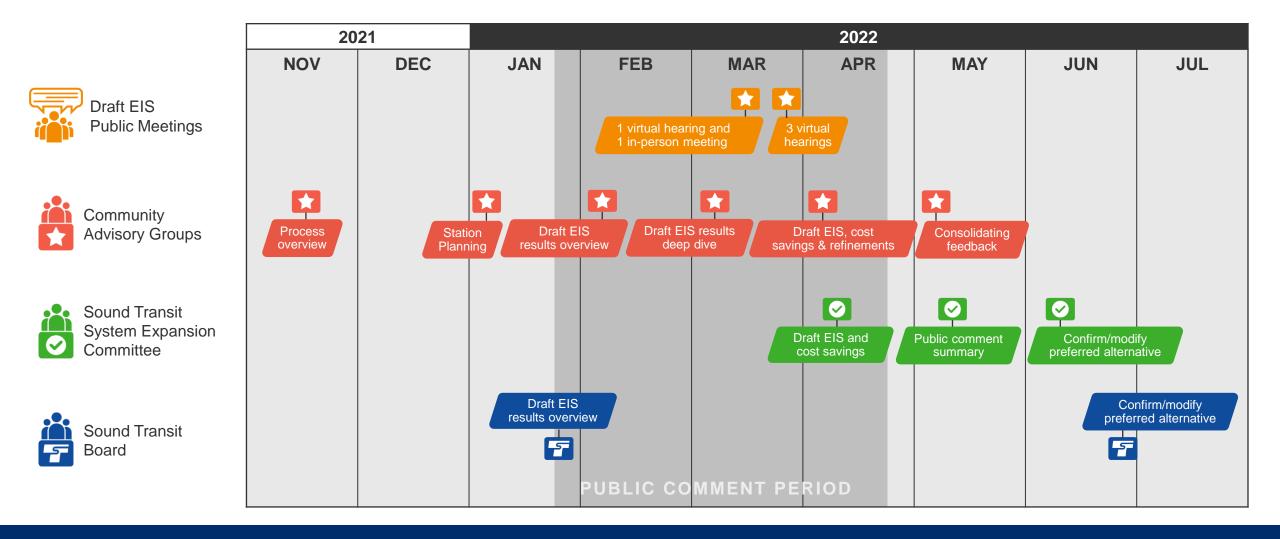
EXECUTIVE SUMMARY





January 2022

Community engagement and collaboration Draft Environmental Impact Statement (EIS)





Draft EIS Community Engagement

Online open house () wsblink.participate.online

Community Advisory Groups: 4 meetings/month through May

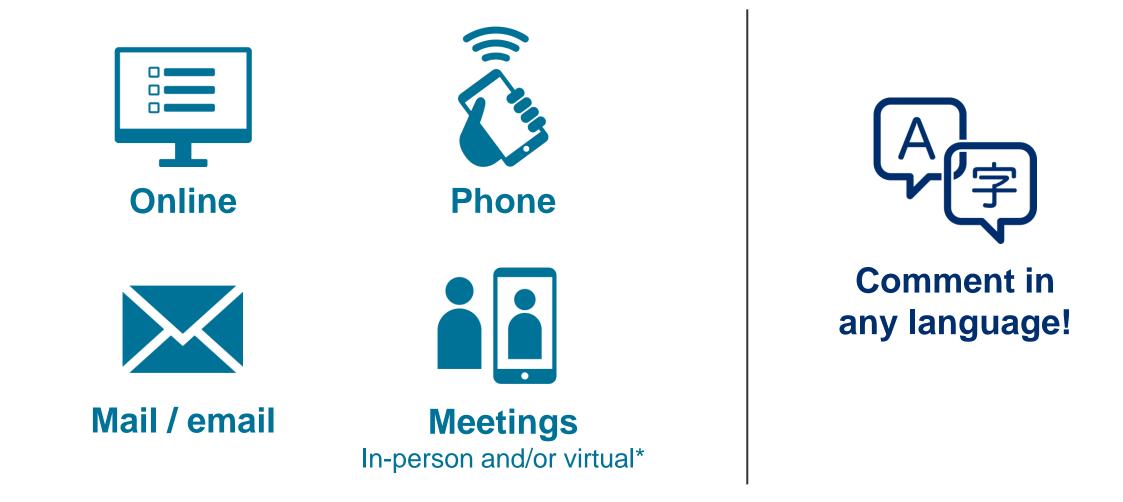
Draft EIS meetings: 4 virtual, one in-person in March

Draft EIS mailer: delivered to 130,000 addresses

Other activities including community briefings/events; fairs, festivals and tabling events; property owner webinars; office hours; community liaison outreach



How can you provide a comment?





What does a comment look like?

- Focus your comments on the information provided in the Draft EIS.
- ✓ The clearer and more concise your comments are, the more effective they will be.



- Whenever possible, identify the section of the Draft EIS on which you are commenting (chapter, section and page number).
- Including additional explanation and relevant facts and references to support your comment is also helpful.



Roles

SoundTransit

- Evaluate potential alignment and station locations.
- Conduct planning, environmental review, and design of the light rail system.
- Build and operate new light rail system.

Center racial equity for better outcomes + Co-planning stations with communities

Seattle

- Elected officials from the City of Seattle on the ST Board that will make final decisions.
- Plan streets, housing, businesses, & open spaces to make great neighborhoods around stations.
- Issue permits to Sound Transit to build stations and track.



Snapshot: Current City Work to Support Communities

- Engaging community in imagining the potential for different station locations and alternatives
- Preparing to make formal comments on the DEIS based on racial equity outcomes, neighborhood planning goals, research, and community feedback
- Listening to communities to guide decisionmaking toward a City position on a preferred alternative



Racial Equity Toolkit (RET): Outcomes

- Advance environmental and economic justice to improve economic and health outcomes for communities of color.
- > Enhance mobility and access for communities of color and low-income populations;
- Create opportunities for equitable development that include expanding housing and community assets for communities of color;
- Avoid disproportionate impacts on communities of color and low-income populations;
- Create a sense of belonging for communities of color at all stations, making spaces where everyone sees themselves as belonging, feeling safe, and welcome; and
- Meaningfully involve communities of color and low-income populations in the project.



RET Report: Environmental Review Phase

- Released as a Draft \succ
- Will be updated based on comments received on the **Draft EIS**



Environmental Review Phase

SoundTransit

Seattle

February 2022 | DRAFT



Agenda

- Welcome and introductions
- Community Engagement and Collaboration
- Draft EIS Results Overview: CID/SODO
- City of Seattle: Engaging in the Draft EIS process
- Next steps, next meeting and online open house

What is typically studied in an EIS?

- Regional transportation
- Transit services
- Arterial and local street systems
- Parking
- Non-motorized facilities
- Navigation
- Freight

Natural environment

- Air quality and greenhouse gas emissions
- Ecosystems
- Water resources
- Geology and soils



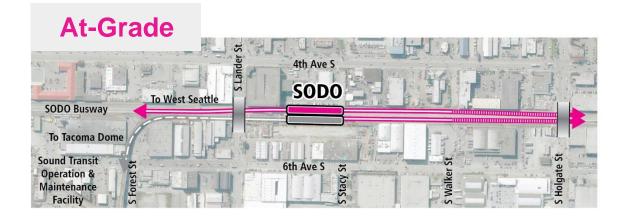
- Acquisitions, displacements and relocations
- Noise and vibration
- Economic effect
- Visual resources
- Parks and recreation
- Land use
- Energy
- Hazardous materials
- Public services
- Historic and archaeological resources
- Social resources, community facilities and neighborhoods
- Electromagnetic fields
- Utilities



Draft EIS alternatives



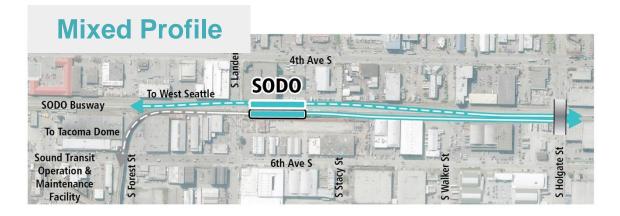


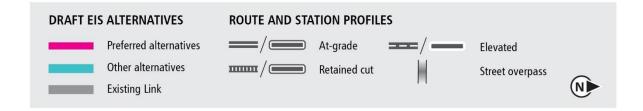


At-Grade Staggered Configuration 4th Ave S SODO To West Seattle SODO Busway To Tacoma Dome St Sound Transit Holgate : 6th Ave S St **Operation &** Stacy Walke Maintenance Facility

At-Grade South Station Option

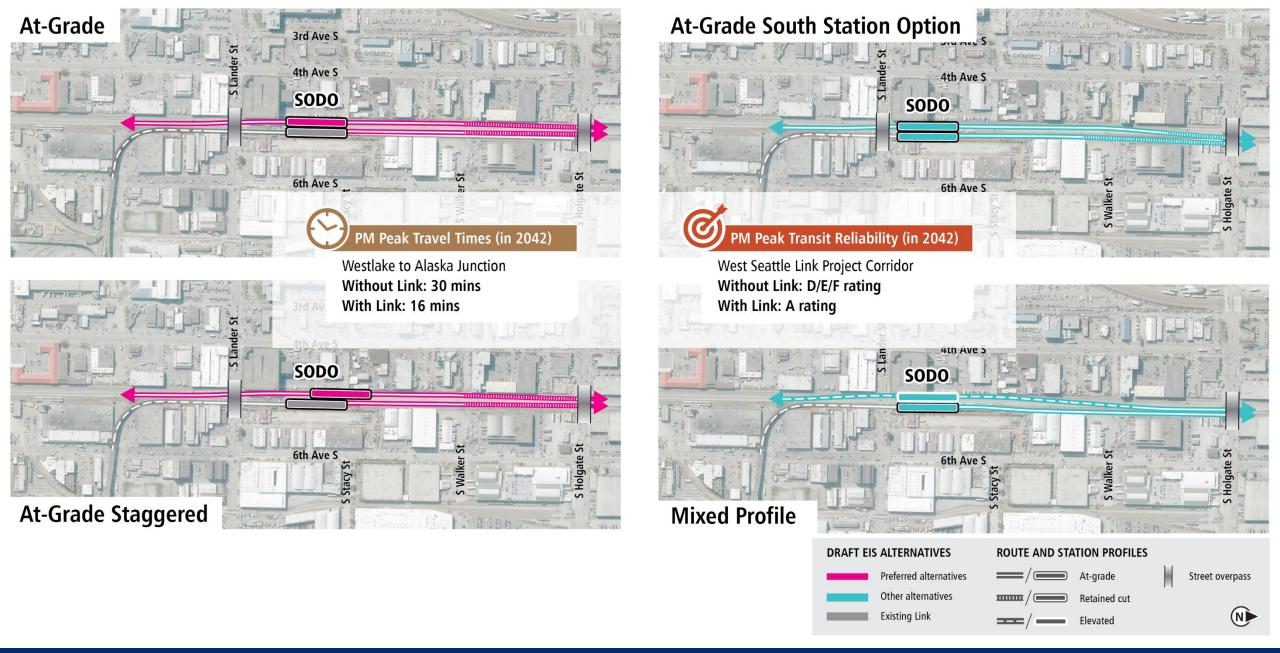




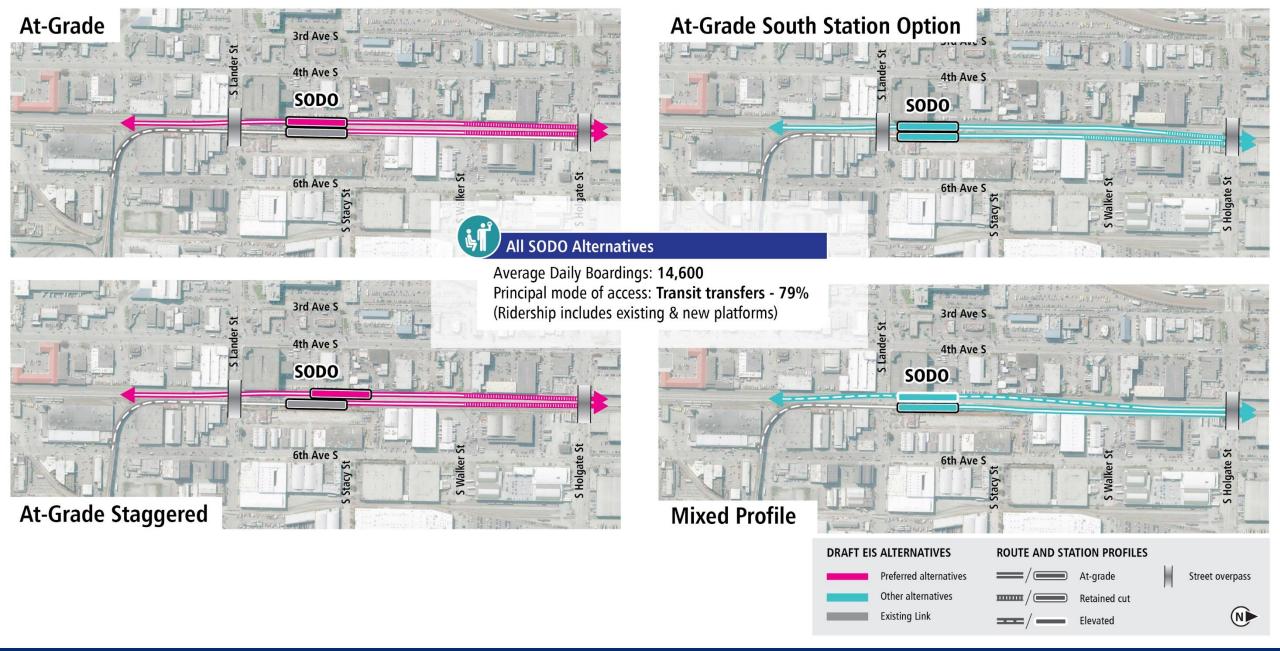


³⁰ Draft EIS alternatives SODO



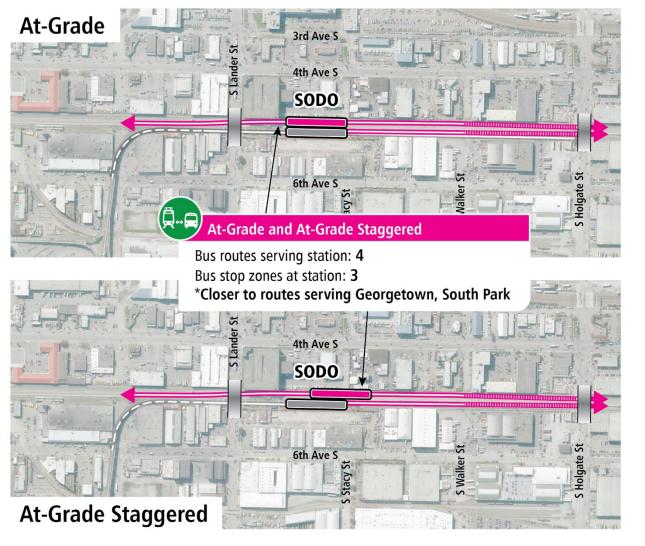


³¹ Travel Times and Reliability (2042) SODO



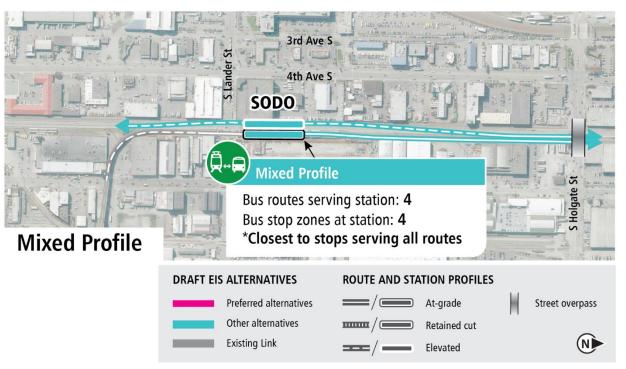
³² Ridership (2042) SODO





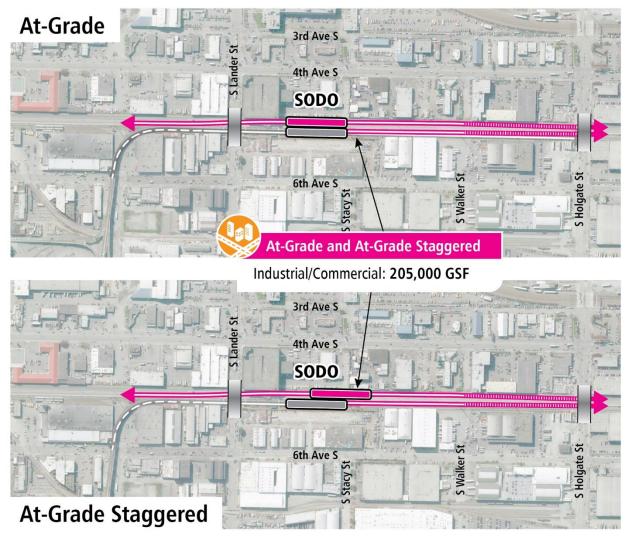
Note: Assumes MetroConnects 2040 vision network and service designations. *Key transit integration consideration.





³³ Transit Integration SODO





Note: Current zoning designations and station footprints were used to model capacity and feasibility of potential development sites. In some cases, modified zoning was assumed. Assumptions do not constitute official policy. All unit and square footage counts are approximate.

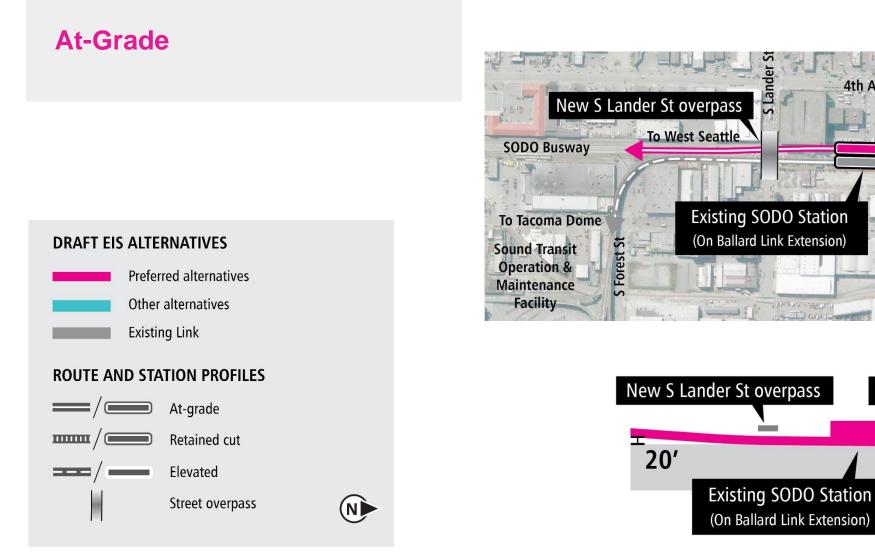




³⁴ **TOD Potential SODO**



Preferred alternative



Diagrams are not to scale and all measurements are approximate for illustration purposes only.

4th Ave S

³⁶ Preferred alternative SODO



New S Holgate St

overpass

운

S

New S Holgate St

overpass

New SODO Station (West Seattle Link Extension)

S

S Walker

New SODO Station (West Seattle Link Extension)

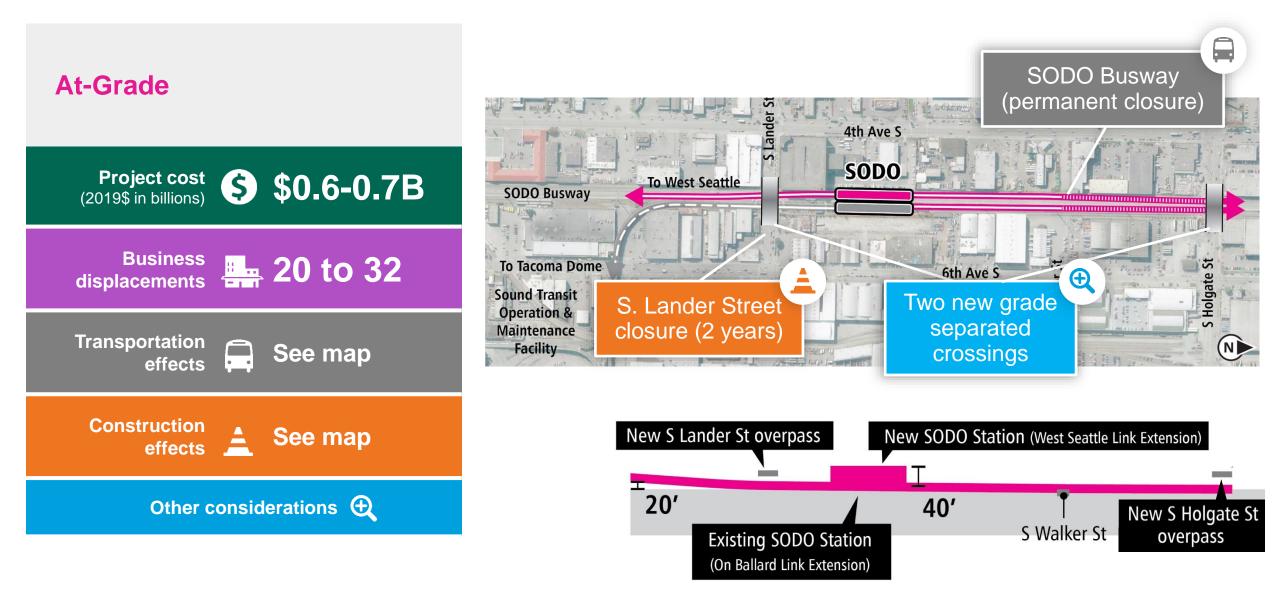
S Walker St

6th Ave S

Stacy St

S

40'



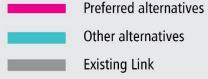
Diagrams are not to scale and all measurements are approximate. The above information is for illustration only. Please refer to DEIS for further detail.

³⁷ **Preferred alternative SODO**

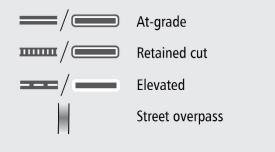


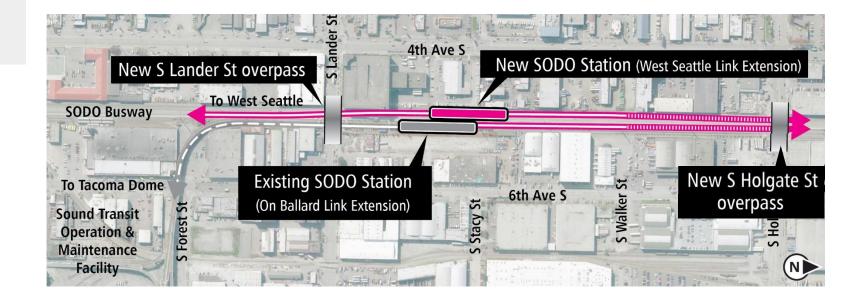
At-Grade Staggered Station Configuration

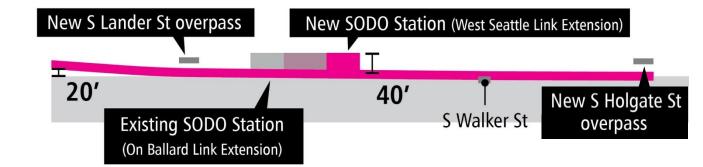




ROUTE AND STATION PROFILES





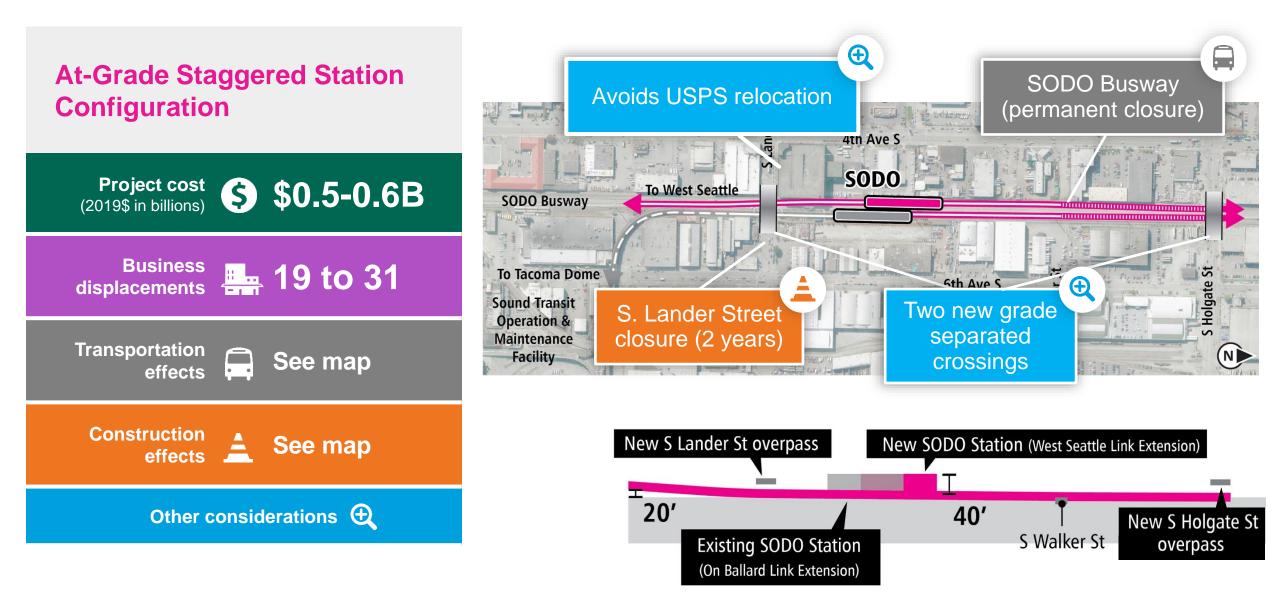


Diagrams are not to scale and all measurements are approximate for illustration purposes only.

³⁸ Preferred alternative SODO

(N)





Diagrams are not to scale and all measurements are approximate. The above information is for illustration only. Please refer to DEIS for further detail.

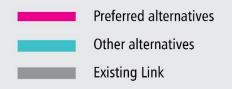
³⁹ Preferred alternative SODO



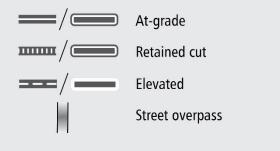
Other Draft EIS alternatives

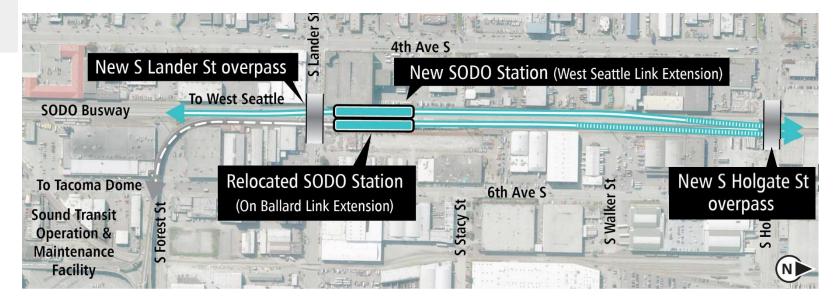
At-Grade South Station Option

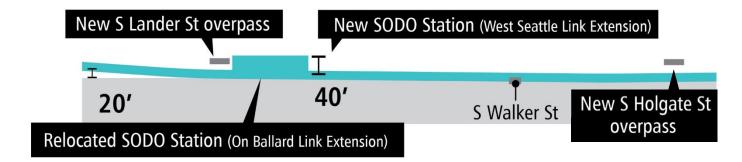










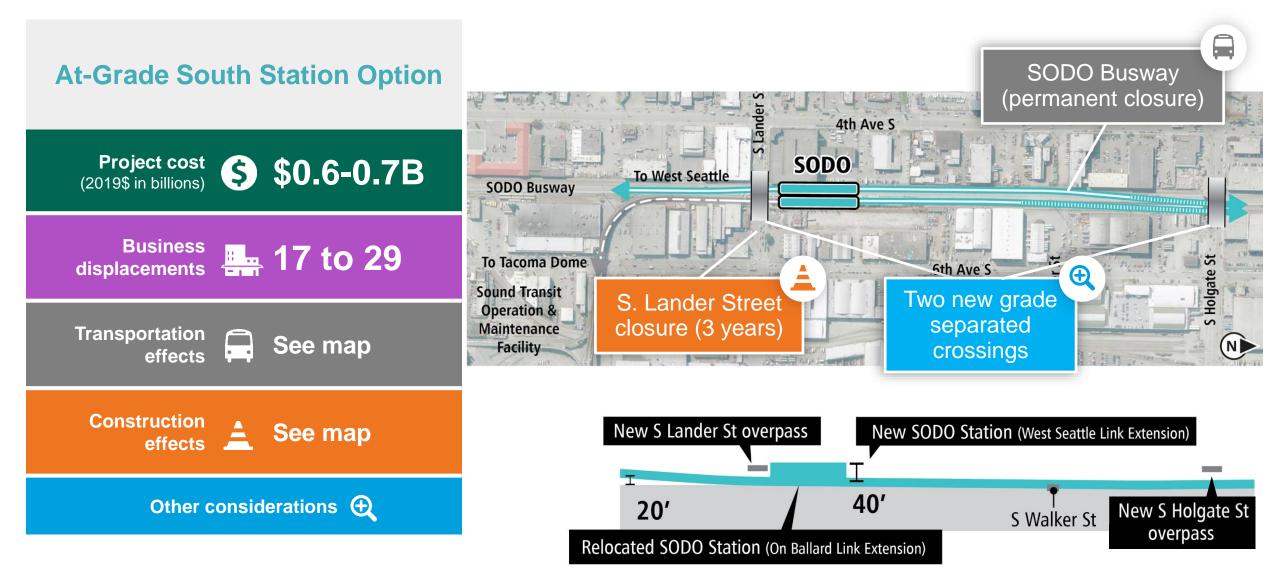


Diagrams are not to scale and all measurements are approximate for illustration purposes only.

41 Other DEIS alternatives SODO

(N)





Diagrams are not to scale and all measurements are approximate. The above information is for illustration only. Please refer to DEIS for further detail.

⁴² Other DEIS alternatives SODO

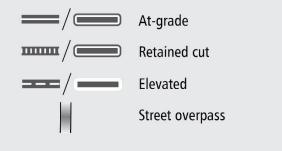


Mixed Profile

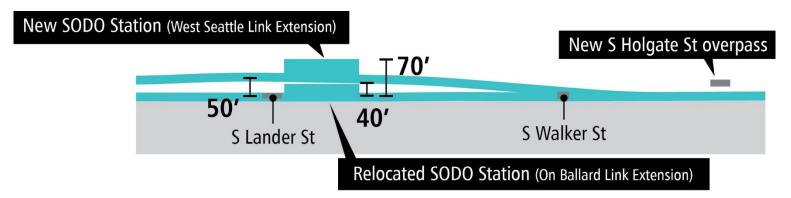




ROUTE AND STATION PROFILES





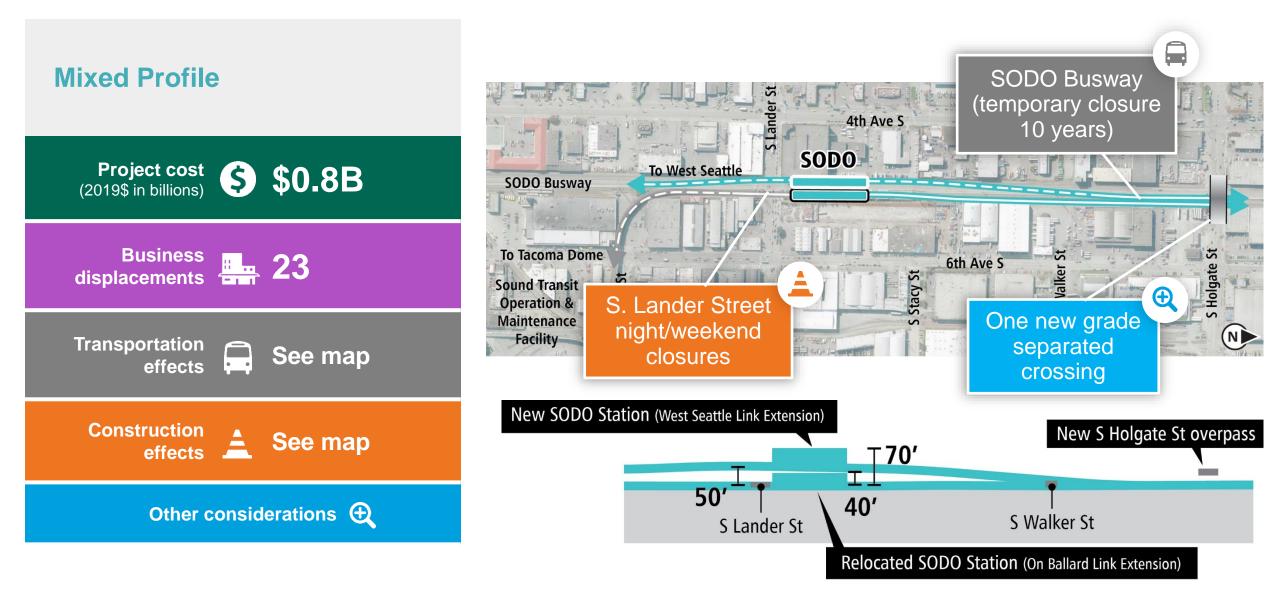


Diagrams are not to scale and all measurements are approximate for illustration purposes only.

43 Other DEIS alternatives SODO

(N)





Diagrams are not to scale and all measurements are approximate. The above information is for illustration only. Please refer to DEIS for further detail.

44 Other DEIS alternatives SODO



	At-Grade	At-Grade Staggered Station Configuration	At-Grade South Station Option	Mixed Profile	
(2019\$ in billions)	\$0.6-0.7B	\$0.5-0.6B	\$0.6-0.7B	\$0.8B	
Business	20 to 32	19 to 31	17 to 29	23	
Transportation effects	SODO Busway (permanent closure)	SODO Busway (permanent closure)	SODO Busway (permanent closure)	SODO Busway (temporary closure 10 years)	
Construction	S. Lander Street closure (2 years)	S. Lander Street closure (2 years)	S. Lander Street closure (3 years)	S. Lander Street closure (nights/weekends)	
	Two new grade separated crossings	Two new grade separated crossings	Two new grade separated crossings	One new grade separated crossing	
Other considerations	Connects to CID 4th Shallow, 5th Shallow, 5th Shallow Diagonal and 5th Deep	Connects to CID 4th Shallow, 5th Shallow, 5th Shallow Diagonal and 5th Deep	Connects to all CID alternatives	Connects to CID 4th Shallow, 5th Shallow and 5th Shallow Diagonal	
	The above information is for illustration only.	Avoids USPS relocation		Performance	

The above information is for illustration only. Please refer to DEIS for further detail.

Lower performing \longleftrightarrow Higher performing



45 Draft EIS alternatives Summary

Draft EIS alternatives

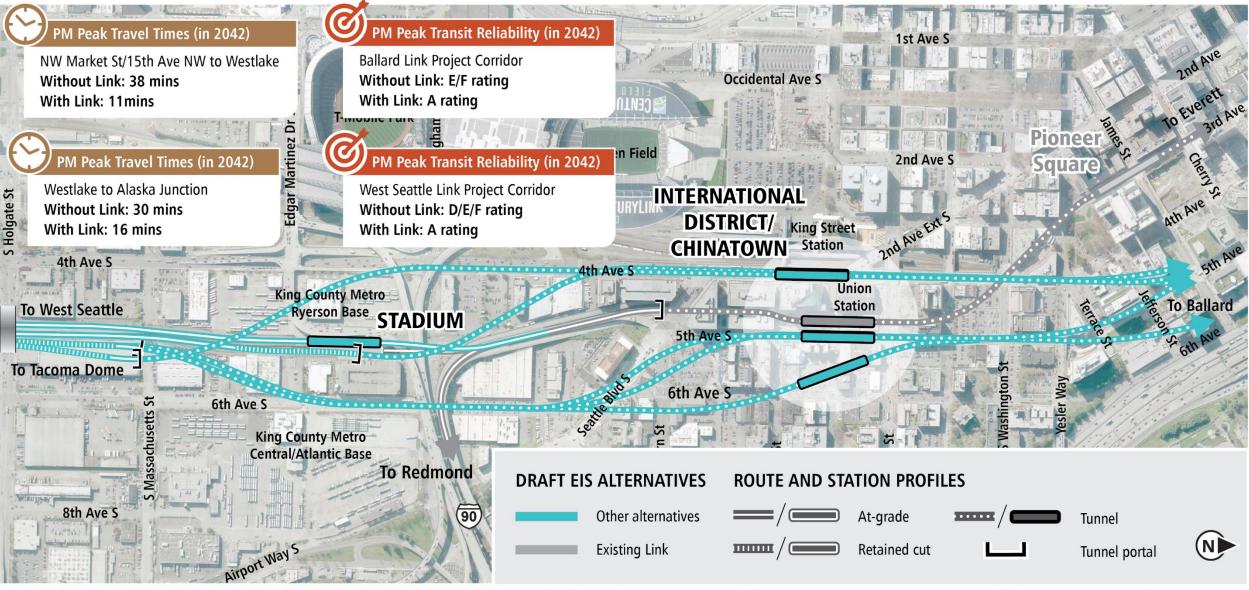






Draft EIS alternatives Chinatown/ID

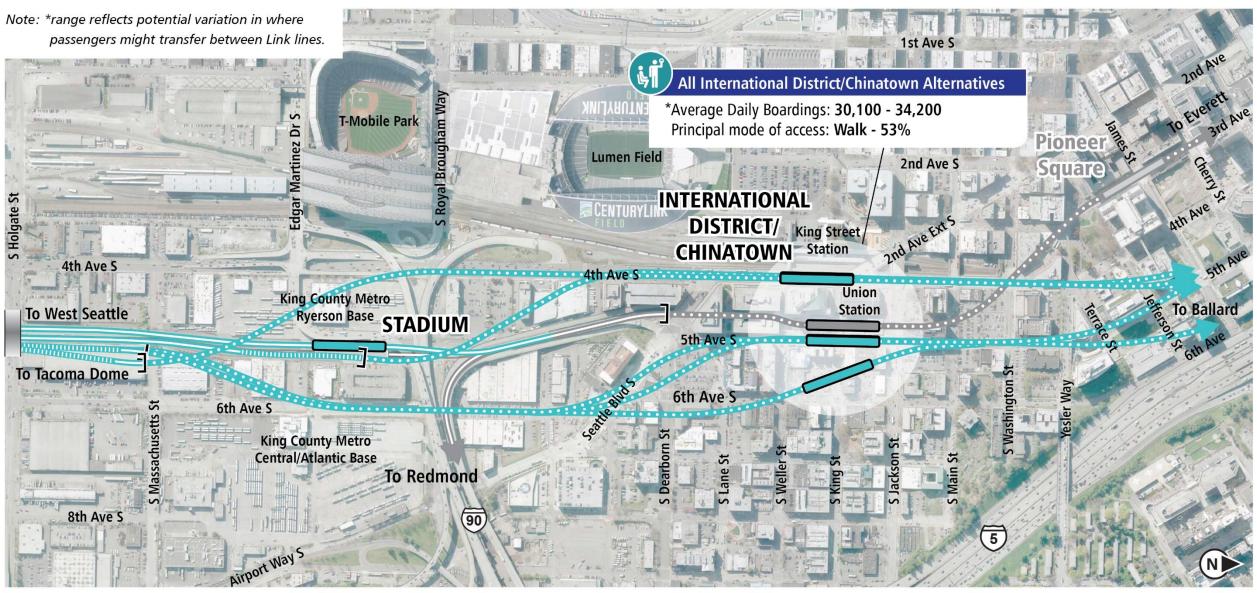




Note: The International District/Chinatown Station 4th Avenue Shallow Alternative would necessitate reconstruction of the existing Stadium Station.

48 Travel Times and Reliability (2042) CID

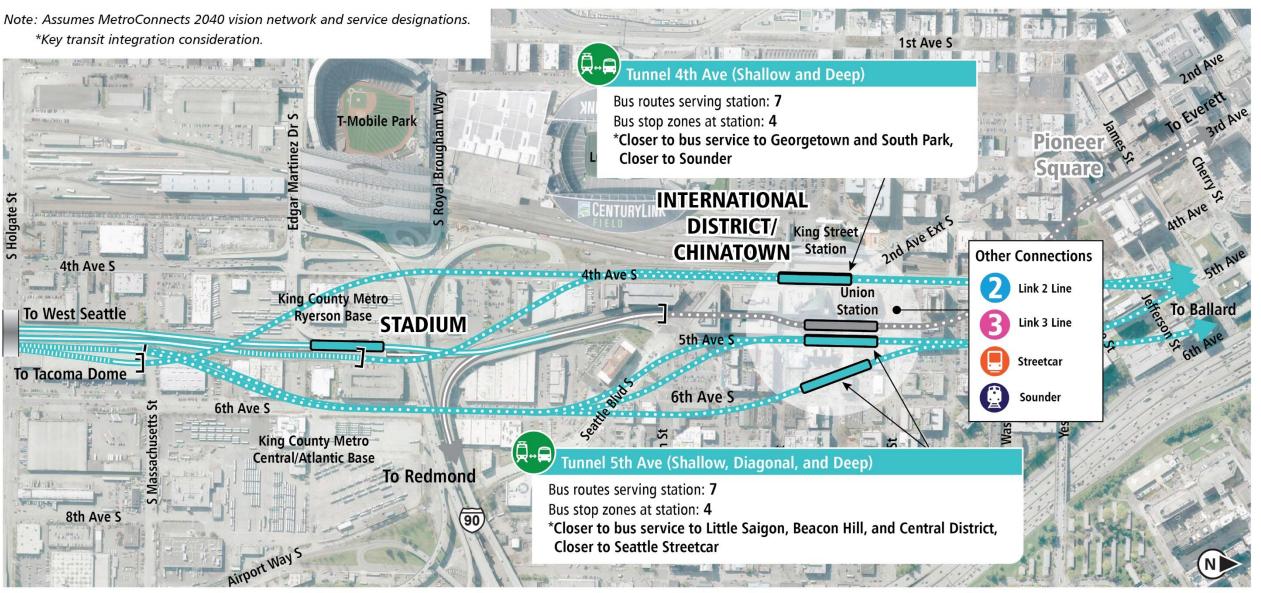




Note: The International District/Chinatown Station 4th Avenue Shallow Alternative would necessitate reconstruction of the existing Stadium Station.

49 Ridership (2042) CID



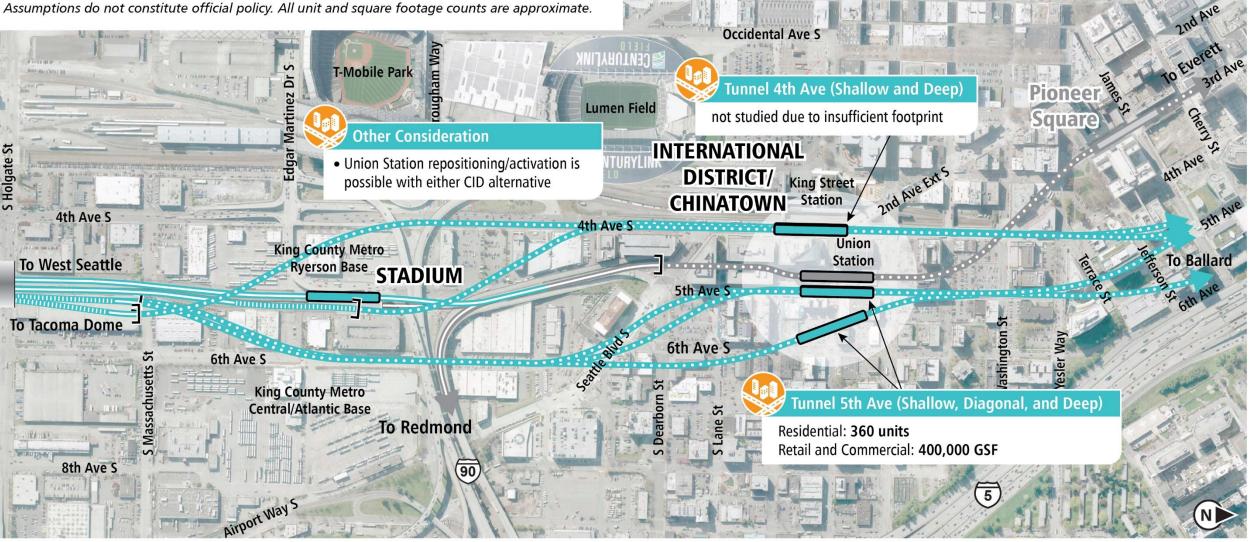


Note: The International District/Chinatown Station 4th Avenue Shallow Alternative would necessitate reconstruction of the existing Stadium Station.

50 Transit Integration CID



Note: Current zoning designations and station footprints were used to model capacity and feasibility of potential development sites. In some cases, modified zoning was assumed. Assumptions do not constitute official policy. All unit and square footage counts are approximate.



Note: The International District/Chinatown Station 4th Avenue Shallow Alternative would necessitate reconstruction of the existing Stadium Station.

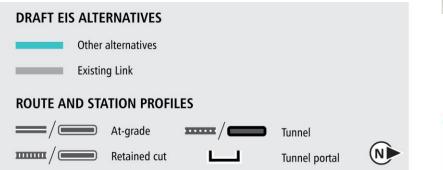
51 **TOD Potential CID**




1st Ave S

4th Shallow

4th Shallow

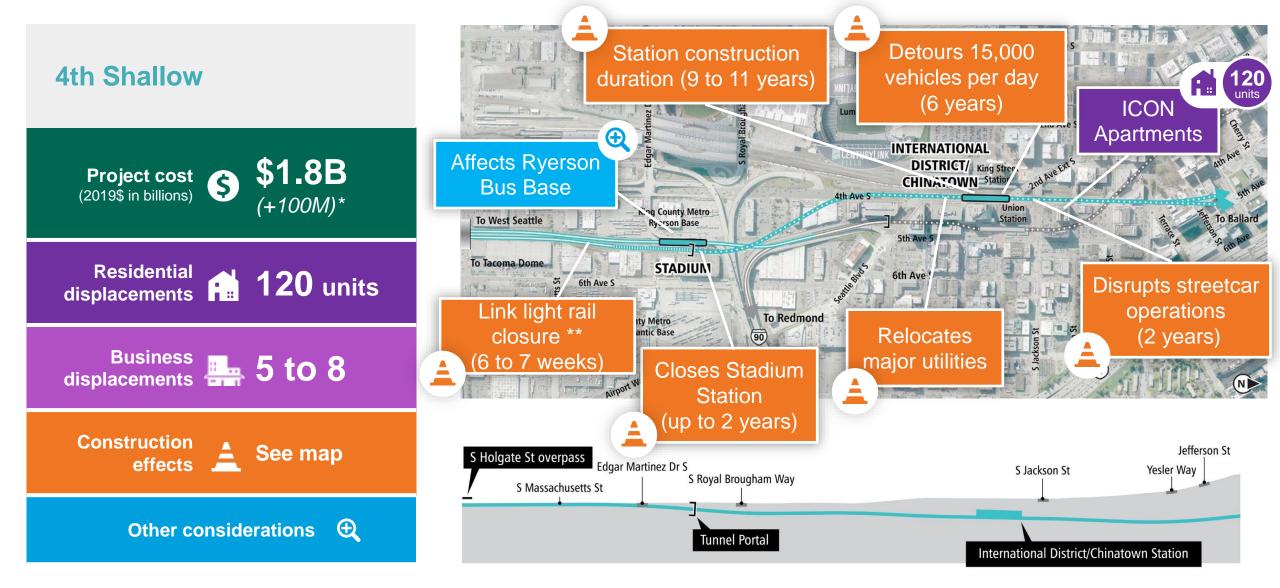






The 4th Avenue Shallow alternative would necessitate reconstruction of the existing Stadium Station. Diagrams are not to scale and all measurements are approximate for illustration purposes only.

⁵³ Draft EIS alternatives CID



*Additional cost to the preferred alternative in the Downtown Segment as compared to the 5th Shallow connection) The 4th Avenue Shallow alternative would necessitate reconstruction of the existing Stadium Station. Diagrams are not to scale and all measurements are approximate. The above information is for illustration only. Please refer to DEIS for further detail.

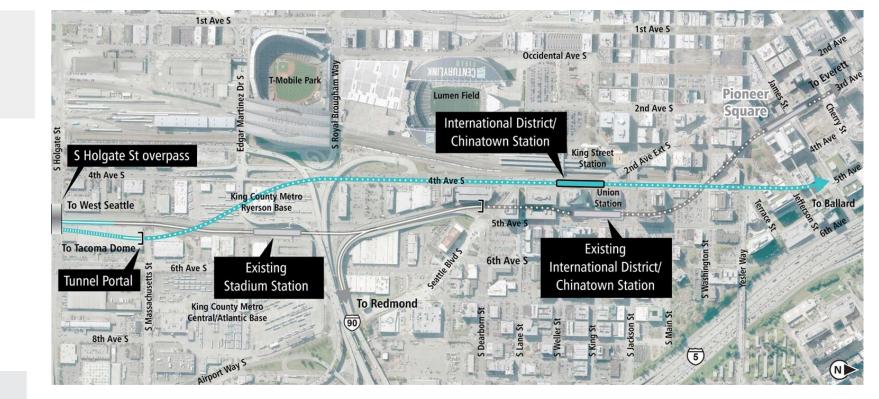
** Between SODO and International District/Chinatown stations

⁵⁴ Draft EIS alternatives CID

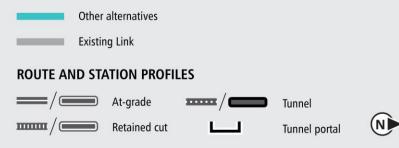


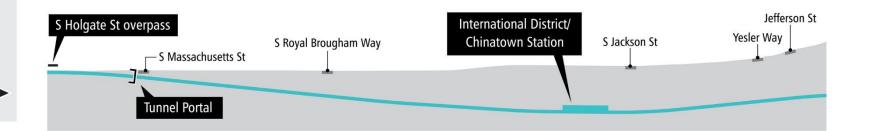


4th Deep Station Option





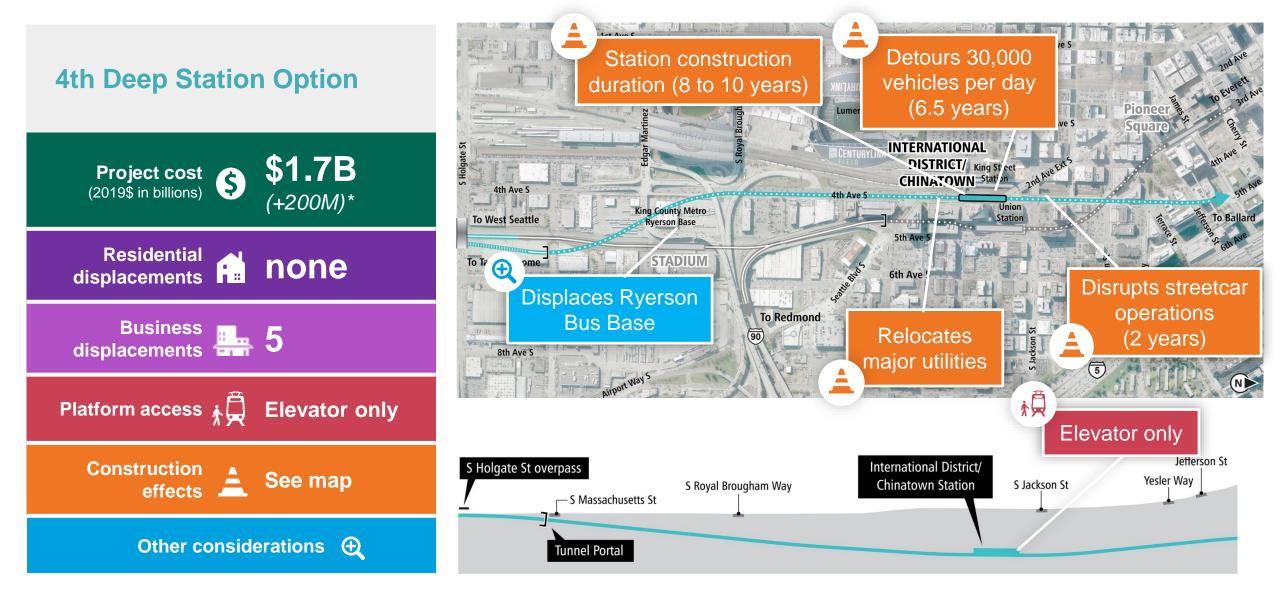




Diagrams are not to scale and all measurements are approximate for illustration purposes only.

⁵⁶ Draft EIS alternatives CID





*Additional cost to the preferred alternative in the Downtown Segment as compared to the 5th Shallow connection) Diagrams are not to scale and all measurements are approximate. The above information is for illustration only. Please refer to DEIS for further detail.

⁵⁷ Draft EIS alternatives CID

5th Shallow

5th Shallow



Lumen Field

Existing International District/

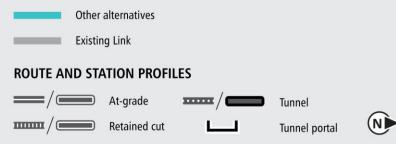
1st Ave S

S

b

T-Mobile Par

DRAFT EIS ALTERNATIVES





Diagrams are not to scale and all measurements are approximate for illustration purposes only.

1st Ave S

2nd Ave S

Pioneer

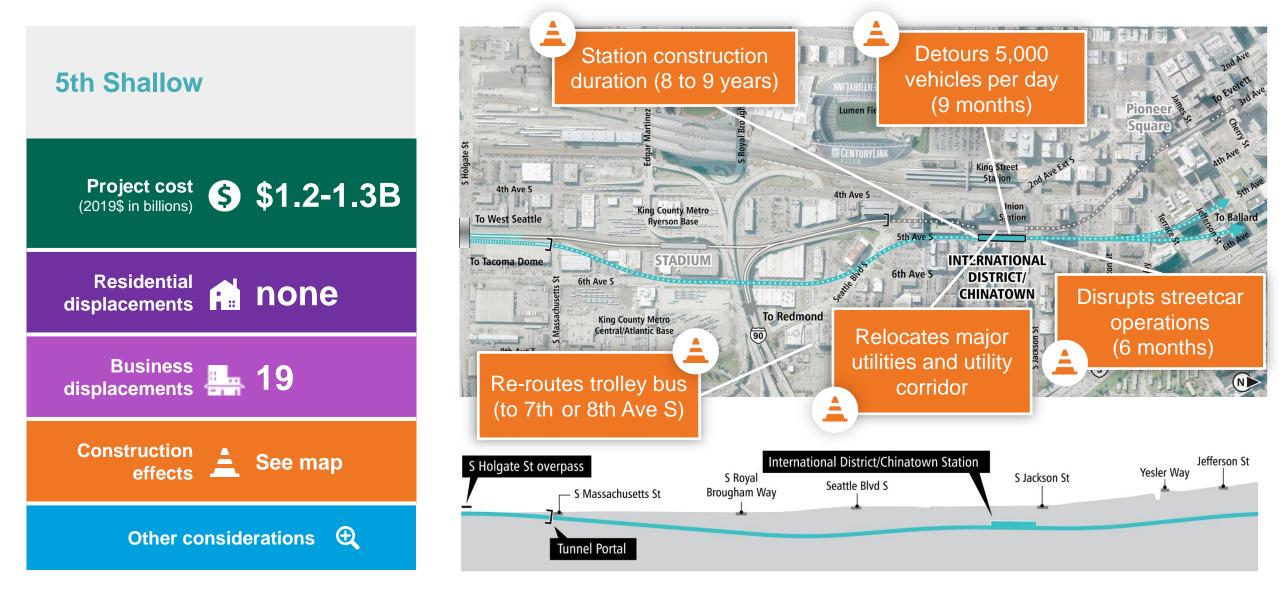
Square

Occidental Ave

King Street

Draft EIS alternatives CID 59





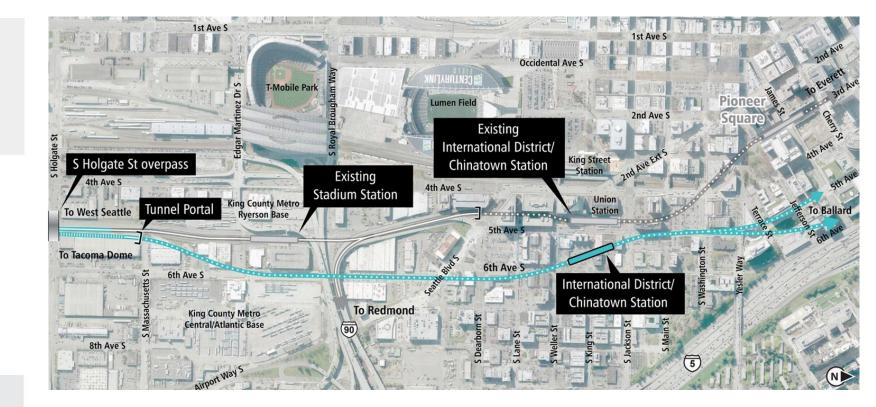
Diagrams are not to scale and all measurements are approximate. The above information is for illustration only. Please refer to DEIS for further detail.

60 Draft EIS alternatives CID

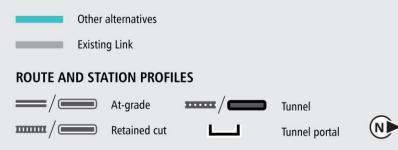


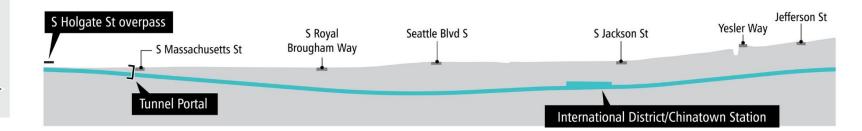
5th Shallow Diagonal

5th Shallow Diagonal Station Configuration





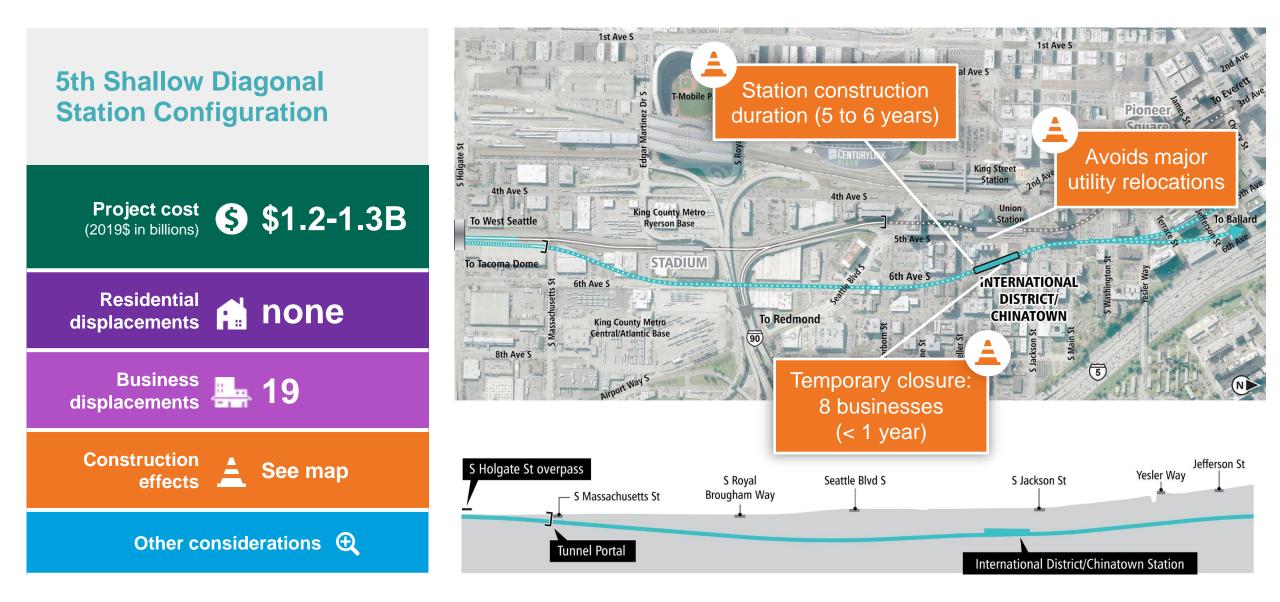




Diagrams are not to scale and all measurements are approximate for illustration purposes only.

62 **Draft EIS alternatives CID**





Diagrams are not to scale and all measurements are approximate. The above information is for illustration only. Please refer to DEIS for further detail.

⁶³ Draft EIS alternatives CID

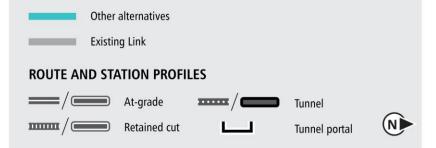


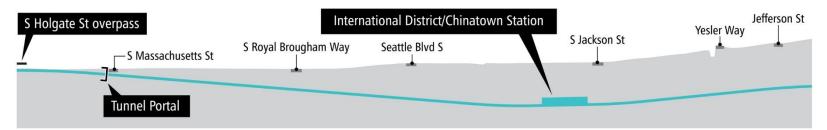


5th Deep Station Option



DRAFT EIS ALTERNATIVES

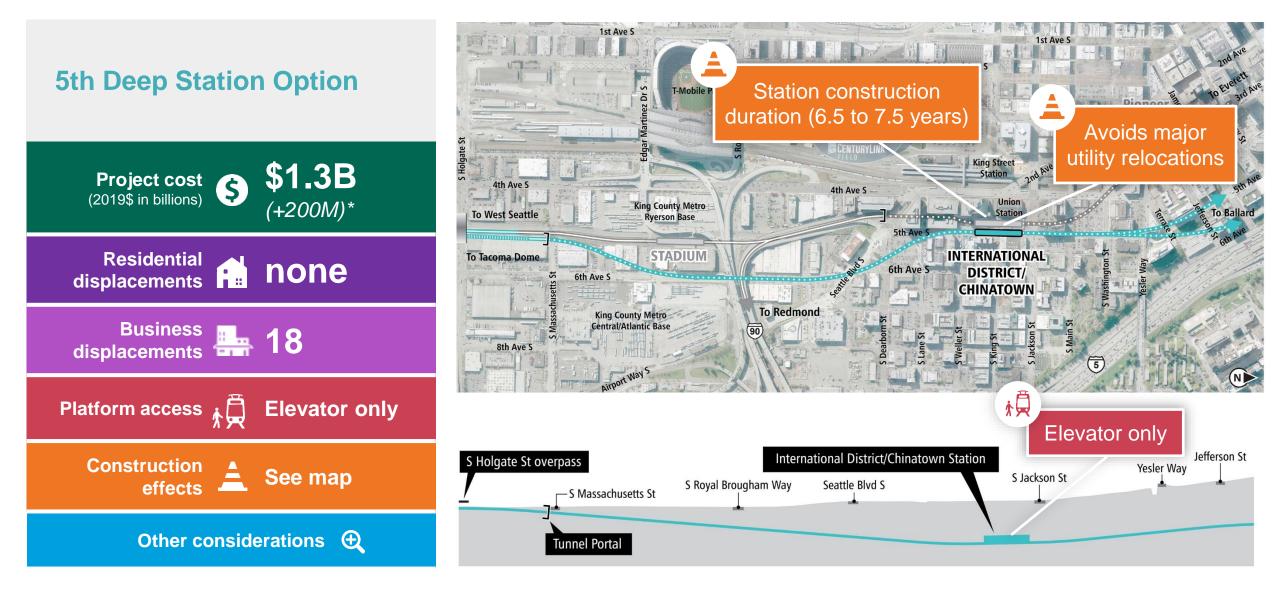




Diagrams are not to scale and all measurements are approximate for illustration purposes only.

65 **Draft EIS alternatives CID**





*Additional cost to the preferred alternative in the Downtown Segment as compared to the 5th Shallow connection) Diagrams are not to scale and all measurements are approximate. The above information is for illustration only. Please refer to DEIS for further detail.

⁶⁶ Draft EIS alternatives CID



	4th Shallow	4th Deep	5th Shallow	5th Shallow Diagonal Station Configuration	5th Deep
Project cost (2019\$ in billions)	\$1.8B <i>(</i> +\$ <i>100M)</i> *	\$1.7B <i>(+200M)*</i>	\$1.2-1.3B	\$1.2-1.3B	\$1.3B <i>(+200M)</i> *
Residential name	120 units	none	none	none	none
Business displacements	5 to 8	5	19	19	18
Platform access _於 員		Elevator only			Elevator only
Construction effects	Station construction duration (9 to 11 years)	Station construction duration (8 to 10 years)	Station construction duration (8 to 9 years)	Station construction duration (5 to 6 years)	Station construction duration (6.5 to 7.5 years)
	Detours 15,000 vehicles per day (6 years)	Detours 30,000 vehicles per day (6.5 years)	Detours 5,000 vehicles per day (9 months)	—	—
	Disrupts streetcar operations (2 years)	Disrupts streetcar operations (2 years)	Disrupts streetcar operations (6 months)	—	—
	Relocates major utilities	Relocates major utilities	Relocates major utilities and utility corridor	Avoids major utility relocations	Avoids major utility relocations
	Closes Stadium Station (up to 2 years)	—	—	—	—
	Link light rail closure ** (6 to 7 weeks)	—	Re-routes trolley bus (to 7th or 8th Ave S)	Temporary closure: 8 businesses (< 1 year)	—
	Connects to all Downtown alternatives	Connects only to Downtown 5th Ave/ Harrison St.	Connects to all Downtown alternatives	Connects to all Downtown alternatives	Connects only to Downtown 5th Ave/ Harrison St.
Other considerations	Connects to all SODO Alternatives	Connects only to SODO At- Grade South Station Option	Connects to all SODO alternatives	Connects to all SODO alternatives	Connects to SODO At- Grade, SODO At-Grade
*Additional cost to the preferred alternative in the Downtown Segment as compared to the 5th Shallow connection)	Affects Ryerson Bus Base	Displaces Ryerson Bus Base	places Ryerson Bus Base		Staggered Station Configuration and SODO
** Between SODO and International District/Chinatown stations	The above information is for illustration only. Please refer to DEIS for further detail.			Lower performing \longleftrightarrow Higher performing	At-Grade South Station Option

67 Draft EIS alternatives Summary



Discussion: Hearing from CAG members

Questions? Initial reflections?

What would you like to understand better as you compare alternatives?



Agenda

- Welcome and introductions
- Community Engagement and Collaboration
- Draft EIS Results Overview: CID/SODO
- City of Seattle: Engaging in the Draft EIS process
- Next steps, next meeting and online open house

West Seattle and Ballard Link Extensions City of Seattle DEIS Review

Community Advisory Group Meetings | February 2022



ST3 Light Rail Expansion Team

City's Regulatory Roles in DEIS Review

The City is both a regulator and reviewer for WSBLE.

The City of Seattle is a Cooperating Agency under the National Environmental Policy Act, and a Consulted Agency and an Agency of Jurisdiction under the State Environmental Policy Act.

Under these roles, the City will provide comments on whether the information and analysis are adequate or if additional information is needed to permit the project.



City Scope of WSBLE DEIS Review

Review for compliance and adequacy:

- 1. Does the DEIS demonstrate compliance with City Codes/Director's Rules?
- 2. Does the DEIS identify and evaluate project impacts and include adequate mitigation?
- 3. Does the DEIS meaningfully compare alternatives?

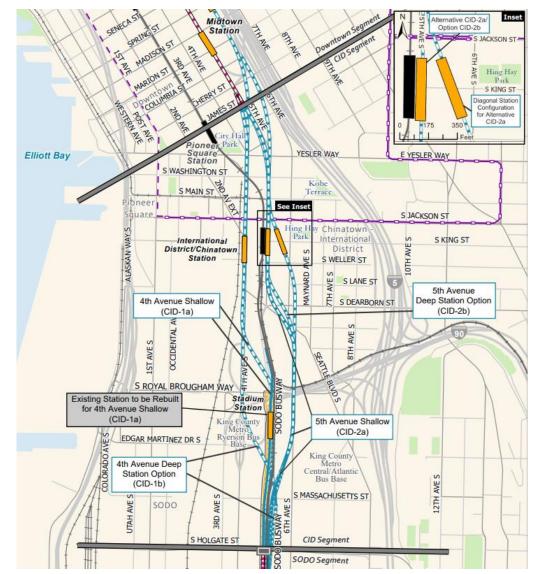
Review for additional strategic questions for the City:

- 4. Does the DEIS adequately analyze impacts to BIPOC communities, propose mitigation, and further the joint Racial Equity Toolkit outcomes?
- 5. How does new DEIS information shape City position on alternatives?



CID Segment Sample Issues

- Code compliance examples: Landmarks, historic and cultural resources; Fire, building, and ADA codes
- Impacts and mitigation examples: Roadways and transit closures; Business displacements, relocations; Surge events; Impacts to City facilities and structures
- RET Outcomes examples: Limit harmful impacts; Maximize connections for all users





Additional questions please contact Jesseca Brand, *Neighborhoods* Jesseca.Brand@Seattle.gov

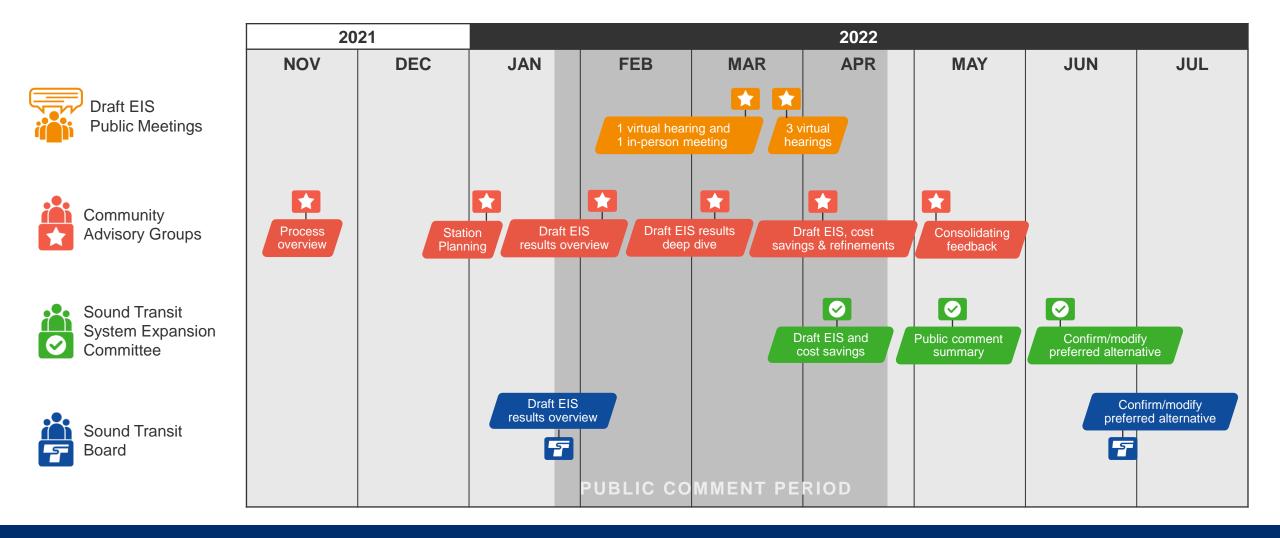


ST3 Light Rail Expansion Team

Agenda

- Welcome and introductions
- Community Engagement and Collaboration
- Draft EIS Results Overview: CID/SODO
- City of Seattle: Engaging in the Draft EIS process
- Next steps, next meeting and online open house

Community engagement and collaboration Draft Environmental Impact Statement (EIS)





Upcoming Community Advisory Groups Draft EIS results overview



Interbay/Ballard Community Advisory Group Tuesday, March 1, 2022 from 5pm to 7pm

Downtown Community Advisory Group Thursday, March 3, 2022 from 5pm to 7pm

West Seattle/Duwamish Community Advisory Group Tuesday, March 8, 2022 from 5pm to 7pm

CID/SODO Community Advisory Group

Thursday, March 10, 2022 from 5pm to 7pm

Advisory group meetings are livestreamed and recorded. For more information and meeting links, visit: wsblink.participate.online



Community Liaisons

Capacity building and reaching more people

- Encourage broad awareness & participation in comment period
- Door-to-Door business outreach
- Ethnic media and social media
- Tabling at stations, community spaces, fairs and festivals
- Interpretation at community meetings
 and briefings





Online Open House

The wsblink.participate.online features:

- Project Overview featuring latest on the project
- **Draft EIS** including an overview and links to the document, where and how to review the document and comment
- **Comment Now** form for comments to be submitted, with tips for writing a helpful comment
- **Stations** overview including the station planning progress report and concepts for each station
- Advisory Groups schedule, agendas, link to livestream and all Community Advisory Group related materials
- **Property Owners** resources including an overview of the process and FAQ's for potentially affected property owners
- **Get Involved** featuring all the ways to connect with the project team and engage on the project and comment

도 SoundTransif ESPAÑOL | TIÊNG VIÊT | 正體字/繁體字 | 简化字 | 한국인 | TAGALOG | 차매ርኛ | Русский | Ромена by 이 파 () West Seattle and Ballard Link Extensions Comment period: Jan. 28-April 28, 2022

 Welcome
 Overview
 Draft EIS
 Comment now
 Stations
 Advisory groups
 Property owners

 Get involved

Welcome

The results are in - review the environmental analysis now!

The <u>West Seattle and Ballard Link Extensions</u> (WSBLE) project is in the formal public comment period for the Draft Environmental Impact Statement (EIS). This is an especially important time to get involved and tell us what you think!

Share your thoughts by April 28, 2022

- Since May 2019, we have been studying <u>multiple light rail routes and</u> <u>station locations (called alternatives)</u> and conducting an environmental review of the project.
- This analysis is now available for review and public comment. We are accepting <u>comments</u> on the Draft EIS until April 28, 2022. This comment period is an important opportunity to help shape how light rail fits in your community.
- After reviewing the Draft EIS and the comments from agency partners and the public, the Sound Transit Board will confirm or modify the preferred alternative and station locations. Your input is an essential element the Board will use to understand community priorities.
- Responses to Draft EIS comments will be included in the Final EIS, scheduled to be published in 2023. The Sound Transit Board will then select the project to be built and the Federal Transit Administration (FTA) will release a Record of Decision.



About the project

The West Seattle and Ballard Link Extensions will provide fast, reliable light rail connections to dense residential and job centers throughout the region. In addition, a new downtown Seattle light rail tunnel will provide capacity for the entire regional system to operate efficiently. These two separate Link extensions are part of the regional transit system expansion approved by voters in November 2016.

New to the project and looking for more background? Visit the <u>project overview</u> to get up to speed.

What is the Draft EIS?

A Draft Environmental Impact Statement (EIS) is an environmental review document that outlines the possible routes and station locations under consideration – collectively called "alternatives." It will help Sound Transit, our partner agencies, the public and other decision-makers understand the



wsblink.participate.online

